


# Fact sheet for planning levels





# Facts: The Austrian Spatial Development Strategy (Österreichisches Raumentwicklungskonzept, ÖREK)

#### **Legal basis**

 The Austrian Spatial Development Strategy is a voluntary agreement between all members of the Austrian Conference on Spatial Planning (Österreichische Raumordnungskonferenz, ÖROK) and serves as a strategic steering instrument for coordination.

#### **Competencies**

• The ÖROK is a permanent body made up of representatives from the federal government, states and municipalities to enable cooperation among all relevant territorial authorities. Since 1981, it has developed the Austrian spatial development strategy every 10 years, providing a non-binding strategic guideline for federal spatial development over the following decade. Its members include all federal ministers and heads of the federal states, the presidents of the Austrian Association of Cities and Towns and the Austrian Association of Municipalities as well as the heads of the social and economic partners with a consulting vote. To execute its tasks at the administrative level, ÖROK employs a Standing Subcommittee as well as several committees and working formats that are made up of representatives of the territorial authorities and the social and economic partners. Apart from the formal bodies, soft governance formats have been gaining significance for ÖROK's work in recent years.

#### **Binding force**

• The strategy is not legally binding, but represents a self-commitment by all ÖROK members and relevant stakeholders in spatial planning.

#### Tasks and content

- ÖREK 2011 has three sections: The introductory section defines the fundamental tenets and main goals of spatial development policy. The Action Plan ÖREK 2011 includes selected action proposals assessed as very important, and presents a summary of their backgrounds and objectives. These summaries describe the work packages that will be further implemented within the scope of ÖREK partnerships. Implementation is described in the third section Outlook and Implementation.
- Systematic monitoring of spatial development has been implemented since 2011. Instruments of the Regional Monitoring System: ÖROK Atlas: web tool which is based on the content of ÖREK 2011 and offers many different materials and indicators for spatial planning analysis in Austria. Spatial Planning Report: published every three years; contains analyses of relevant spatial developments and reports on the activities of ÖROK members relevant to spatial development.
- The elaboration of ÖREK 2030, the next Austrian spatial development strategy, has already started. It builds on
  the content and implementation structures of ÖREK 2011 and will be published in 2021. The central focus lies on
  proactive actions due to the expected social, environmental and technological transformation processes. In
  particular, spatial planning challenges such as environmental protection, adapting to climate change or the
  transformation to a decarbonised society play an essential role.

#### Process, duration, participation

• The development of the strategy includes an extensive participation process (currently ongoing for ÖREK 2030) with conferences, discussion groups, a think tank and young experts. Therefore, it takes over a year for the strategy to be agreed on by all stakeholders.

#### **Duration of validity**

• 10 years

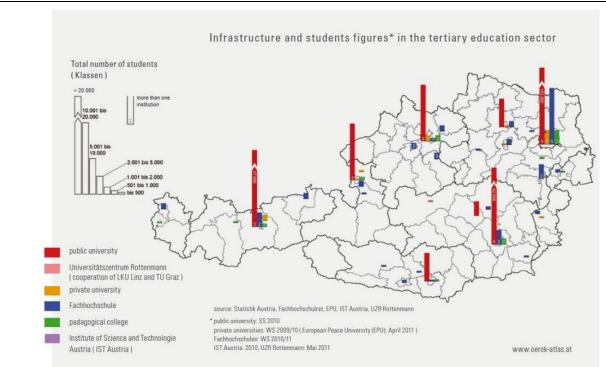


## Details of the plan

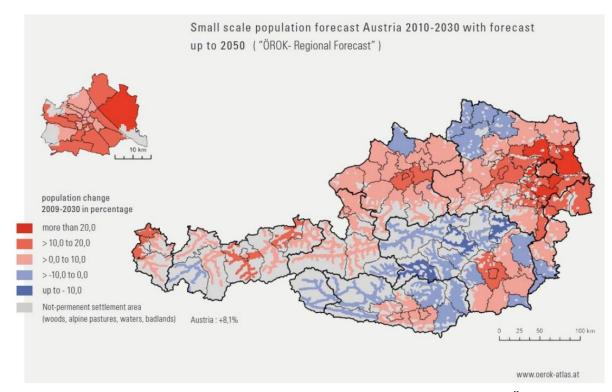






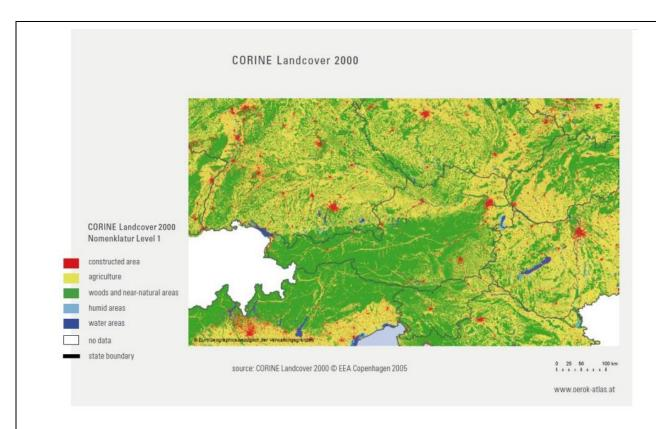


Detail 3: Infrastructure and student figures in the tertiary education sector (ÖREK 2011)

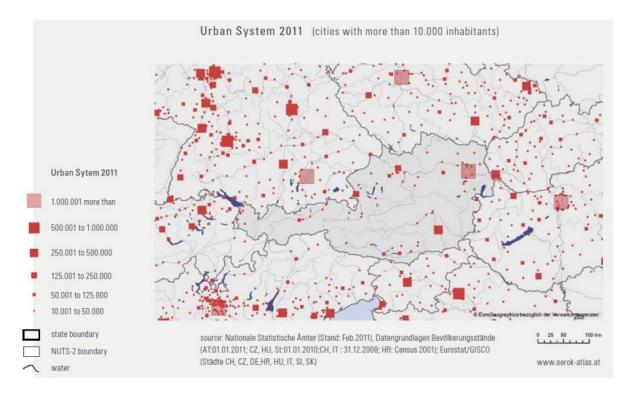


Detail 4: Small-scale population forecast for Austria 2010–2030 with the forecast up to 2050 (ÖREK 2011)



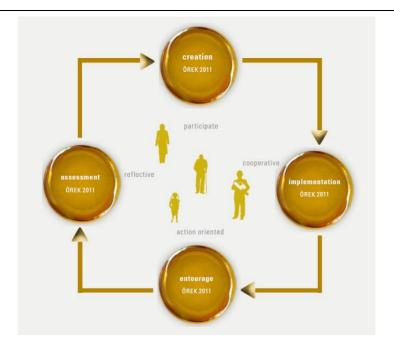


Detail 5: CORINE Land Cover 2000 (ÖREK 2011)



Detail 6: Urban system 2011 – Cities with more than 10,000 inhabitants (ÖREK 2011)





Detail 7: Overarching implementation process (ÖREK 2011)

## **Characteristics**

#### Location of the area

The Austrian Spatial Development Strategy (ÖREK) covers all of Austria.

### **Initial situation**

The strategy replaces the previous version.

#### Particularities of the procedure and/or contents

The strategy is a strategic steering instrument for overarching spatial planning and development on all levels as a programme for action and guidance for all stakeholders.

# **Notes and links**

Austrian Conference on Spatial Planning (ÖROK) (2011). Austrian Spatial Development Strategy ÖREK 2011. Available at: https://www.oerok.gv.at/fileadmin/user\_upload/Bilder/2.Reiter-Raum\_u.\_Region/1.OEREK/OEREK\_2011/ Dokumente\_OEREK\_2011/OEREK\_2011\_EN\_Downloadversion.pdf (15 Jan. 2021).